


information. cooperation. transportation.

# **WELCOME** to the North I-25 Final EIS Public Hearing



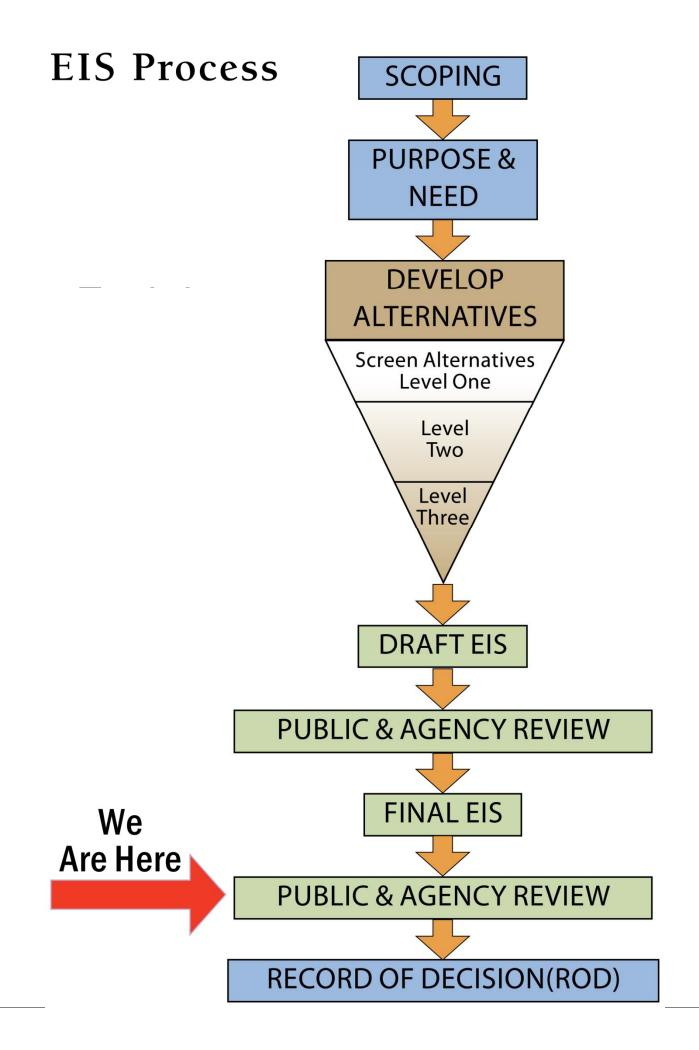
## North I-25 EIS

Lead Agencies

- Federal Highway Administration (FHWA)
- Colorado Department of Transportation (CDOT)







Purpose & Need



#### **O PURPOSE**

Meet long-term travel needs between the Denver metropolitan area and the rapidly growing population centers along the I-25 corridor north to the Fort Collins-Wellington area.

#### NEEDS

- Safety Concerns
- Aging Infrastructure
- Mobility & Accessibility
- Modal Alternatives



# Developing the Preferred Alternative

- Evaluation of the No-Action Alternative, Package A and Package B in the Draft EIS
- Public and agency comments on Draft EIS considered
- Collaborative decision making process to achieve broad community support
- Reached consensus among the 45 communities and agencies



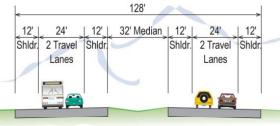


 $\diamond$ 

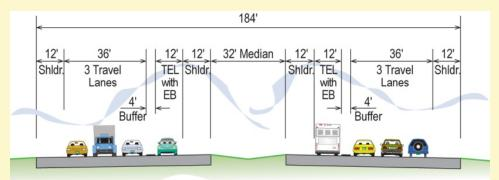
0



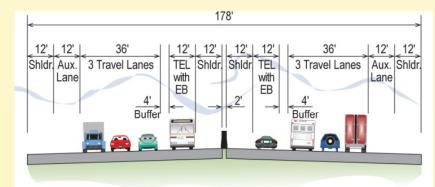
#### I-25 General Purpose Lanes and Tolled Express Lanes



SH 1 to SH 14



SH 14 to SH 7



SH 7 to US 36





#### **Commuter Rail**

- 9 stations
- Single track with passing track
- Operating plan
  - Every 30 minutes during AM and PM peak periods
  - Every 60 minutes during off peak
  - Hours of operation: 4 AM to 1:30 AM
- Maintenance facility in Berthoud
- Feeder bus service provided to commuter rail stations





#### **Express Bus**

- 13 stations
- Operating Plan
  - 8 buses per hour peak period
    - 7 to downtown Denver
    - 1 to DIA
  - 2 buses per hour off peak
    - 1 to downtown Denver
    - 1 to DIA
- Maintenance facility in Greeley





#### **Commuter Bus**

- 5 stations
- Operating plan
  - 60 minutes off-peak service
- Maintenance facility in Greeley





## Evaluation of the Preferred Alternative



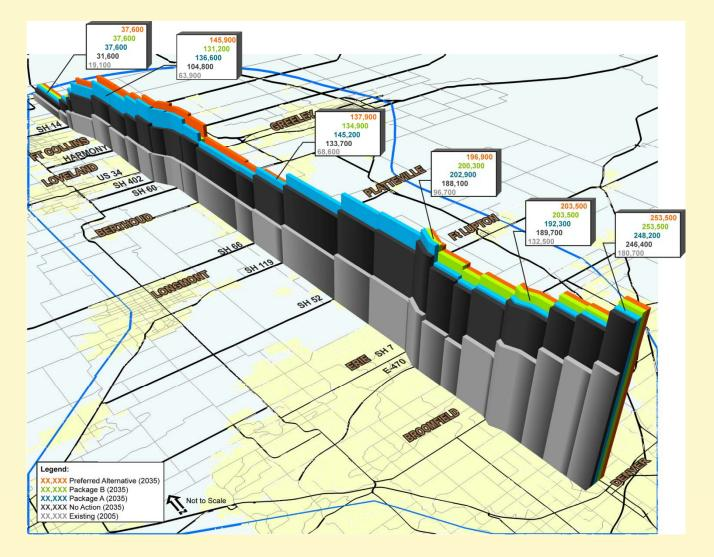


# **Transportation Findings**



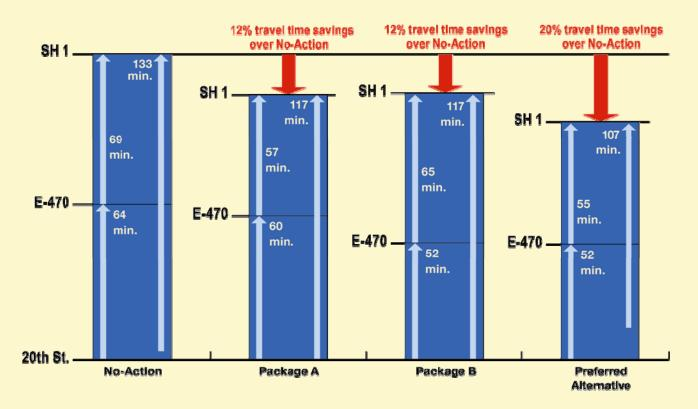


# Daily Traffic Volume Comparison





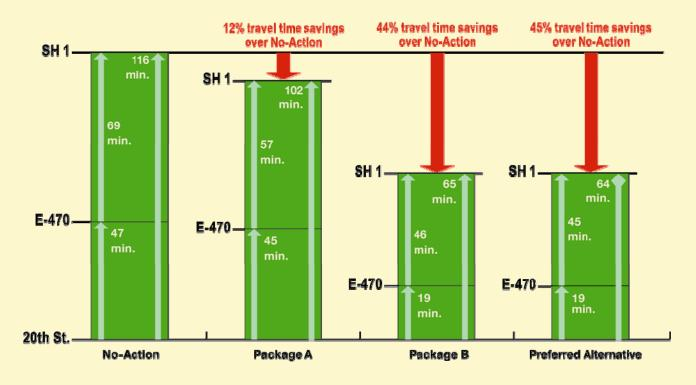
#### Mobility and Accessibility I-25 General Purpose Lane Travel Time Comparison







## Tolled Express Lane Travel Time Comparison

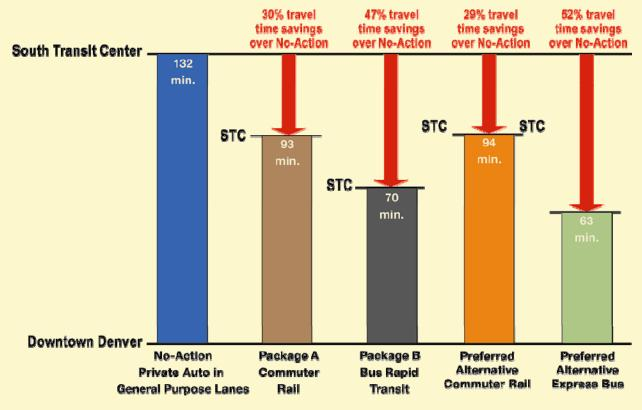






# Transit Travel Time Comparison

#### Fort Collins to Denver

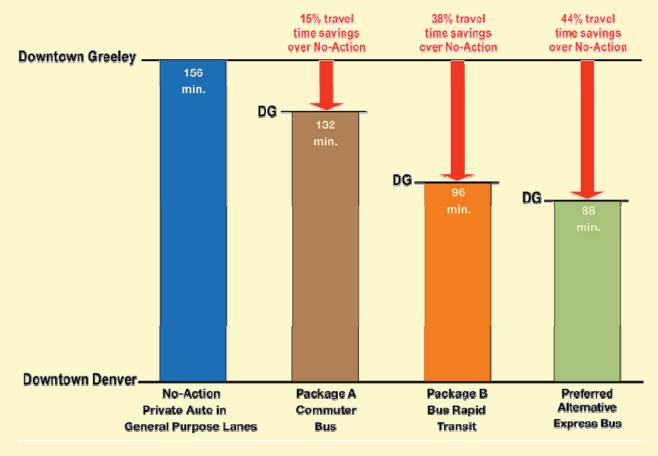






# Transit Travel Time Comparison

#### Greeley to Denver







## **Modal Alternatives**

	Package A	Package B	Preferred Alternative
Modal Options	-Auto -Commuter Bus -Commuter Rail	- Auto - Carpool/ Vanpool - Bus Rapid Transit	- Auto - Carpool/ Vanpool - Express Bus -Commuter Bus -Commuter Rail
Ridership	5,850	6,800	6,500





## Infrastructure

- 94 new structures with the Preferred Alternative
- 87 new structures with Package A
- 94 new structures with Package B
- All of the alternatives would replace pavement that has exceeded its useful life





# Safety

	No Action	Package A	Package B	Preferred Alternative
Annual Crashes	3,975	4,238	4,061	4,399
Crashes/ VMT	1.41	1.33	1.32	1.37
Arterial VMT (million miles)	35.74	35.10	35.45	35.07
Transit Safety (annual injuries)	NA	8	24	11





# **Environmental Findings**





#### Preferred Alternative Environmental Impacts

- Least impact to key natural resources
  - Wetlands
  - Preble's meadow jumping mouse
- Impact to residential areas in Longmont
  - More than Package B but there are clear mobility benefits
  - Less than Package A





## Preferred Alternative Environmental Impacts

- Least overall harm to historic properties and parks
- Land Use Goals
  - More supportive than Package B
- Mitigation
  - Appropriate mitigation identified to address impacts
  - Wetland mitigation is being developed at St. Vrain State Park





# Cost and Funding





#### Capital Costs (2009 dollars)

- Preferred Alternative: \$2.178 billion
  - \$141 M: Express Bus
  - \$12 M: US 85 Commuter Bus
  - \$649 M: Commuter Rail
  - \$1.403B: I-25 TEL/GP
- Funding
  - Based on current sources
  - \$688.4 million between now and 2035





# Identification of Phasing





## Phasing Plan

- Current funding is not sufficient to implement the entire project
- Collaborative decision making process
- Numerous phasing plans evaluated
- Consensus was reached on a 3phase plan
- Projects in Phase 2 or Phase 3 could be moved up if funding becomes available







### Next Steps

- Prepare Record of Decision (ROD) including responses to public comments
- Continue coordination with communities through design efforts
- Current design projects include:
  - SH 56 to SH 66
  - SH 392 to SH 14
  - Fort Lupton park and ride
  - Evans park and ride





# Public Comment

- Public Review
  - Through October 3<sup>rd</sup>
  - Hardcopy available at 26 locations
- Public Hearing
  - Sept 12 Southwest Weld County
  - Sept 13 Longmont Public Library
  - Sept 15 The Ranch Loveland(I-25 & US 34)
- Web Access
  - Throughout review period





# EIS Public Review Locations

-Berthoud Town Hall -Brighton City Hall -CDOT Headquarters -CDOT Region 4, Headquarters -CDOT Region 4, Boulder Residency -CDOT Region 4, Loveland Residency -Dacono City Hall -Erie Town Hall -FHWA Colorado Division Office -Firestone Town Hall -Fort Collin City Building -Frederick Town Hall -Greeley City Building -Greeley Lincoln Park Library -Johnstown Town Hall -Larimer County Building -Longmont Civic Center -Longmont Library -Loveland City Hall -Loveland Library -Mead Town Hall -Milliken Town Hall -Northglenn City Hall -Poudre River Main Library -Thornton City Hall -Weld County Building





## Comments

- Name
- Address
- Comment In 3 minutes or less





## **Public Comments**

 To provide comments after this hearing, please send your comments to:

Mail: North I-25 Project Team c/o Tom Anzia North I-25 EIS 6300 South Syracuse Way, Suite 600 Centennial, CO 80211

Website:

www.coloradodot.info/projects/north-i-25-eis





#### Thank you!



